



Bringing Life Back to the Little Miami State and National Scenic River

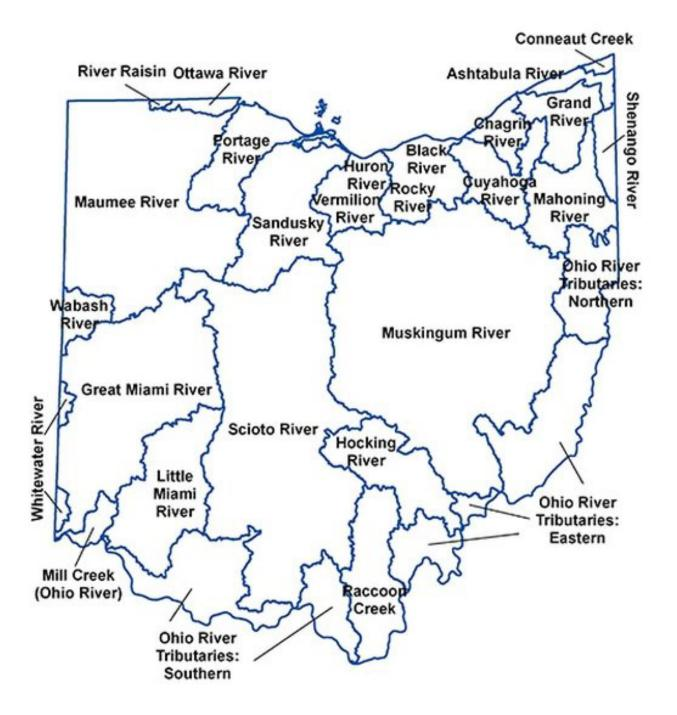
Jason Brownknight Executive Director www.littlemiami.org



Our Mission is to:



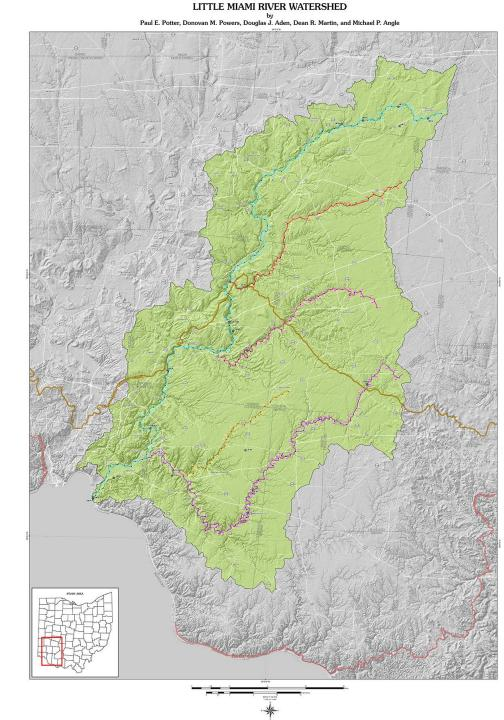
Provide the leadership, resources, and public engagement necessary to protect and restore the Little Miami State and National Scenic River.



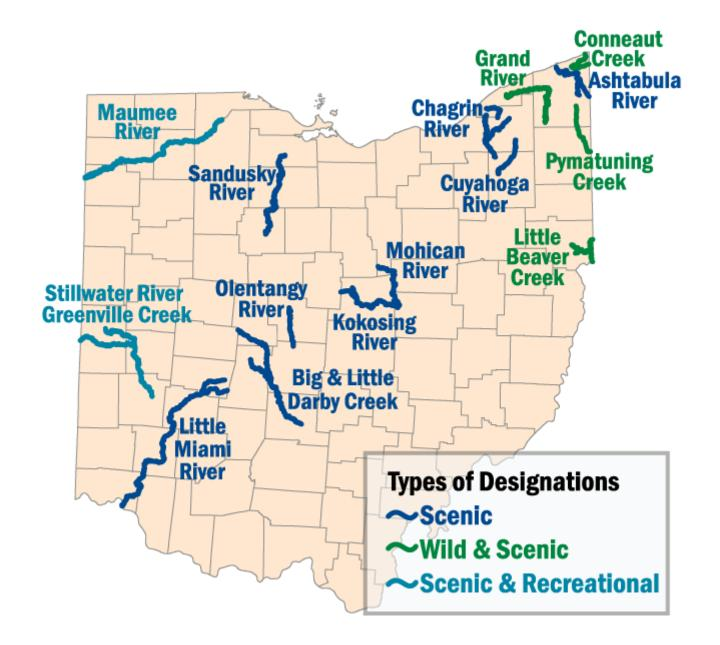
Little Miami State and National Scenic River

Drains through 11 counties spanning over 1.1 million acres.

Mainstem is ~107 miles long



Sources: Ohio EPA (<u>https://epa.ohio.gov</u>), Clermont Sun









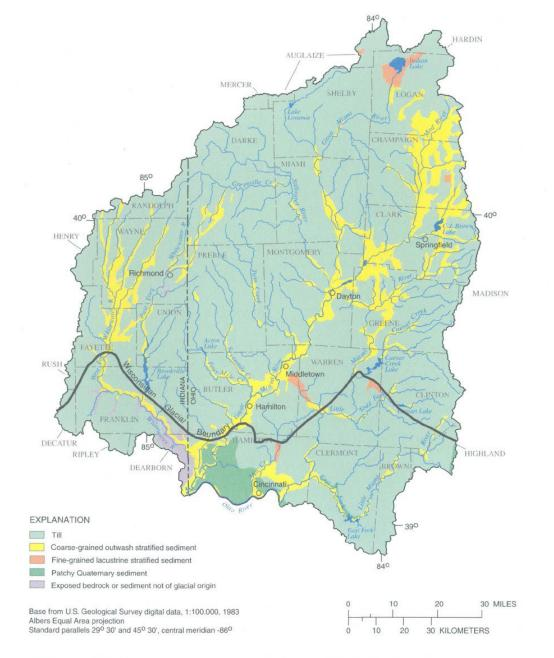
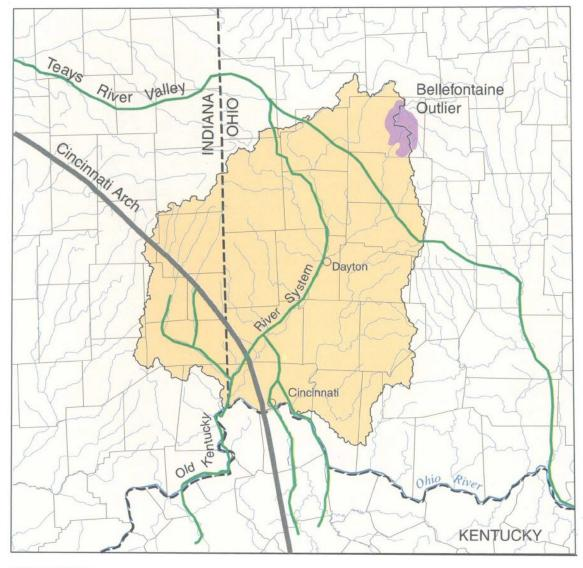


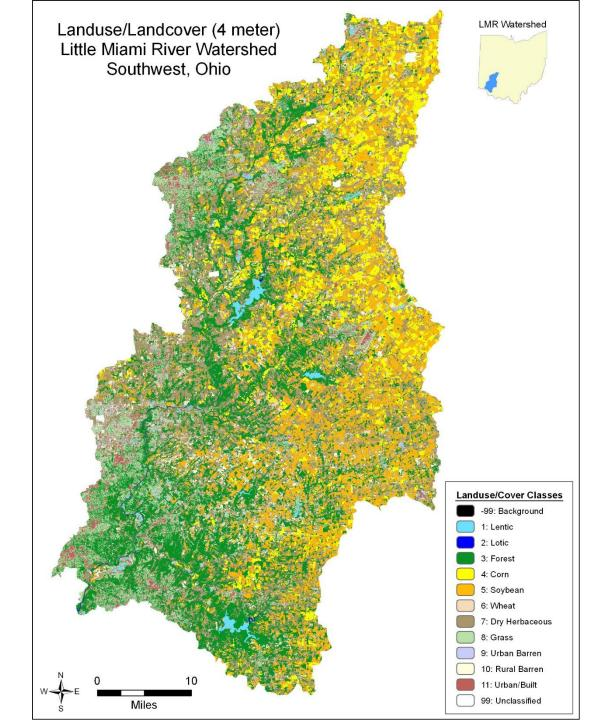
Figure 7. Generalized glacial geology in the Great and Little Miami River Basins, Ohio and Indiana. Exposed glacial deposits of Illinoian age are restricted to the southernmost part of the study area; the boundary marking the southernmost advance of the Illinoian ice sheets is south of the study area. (Data from Soller, 1993, 1998.)




EXPLANATION


- Great and Little Miami River Basin
- Bellefontaine Outlier
- ✓ Teays River Valley and tributaries
- Axis of geologic structural arch

Figure 5. Structural geology of the Great and Little Miami River Basins and surrounding area. (Modified from Goldthwait, 1991; Teller and Goldthwait, 1991; Gray, 1991; Melhorn and Kempton, 1991.)















• Milford 1917

Over 55 years of River Conservation

Little Miami Conservancy

"Someday, a **corridor of green** will stretch from one end of the river to the other. Individuals and families will enjoy the peace and quiet and restoration of spirit that comes with clean water, birds, and trees."

Glenn Thompson







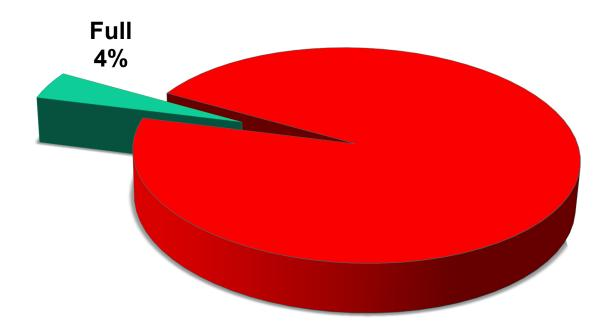




1971 River Clean up

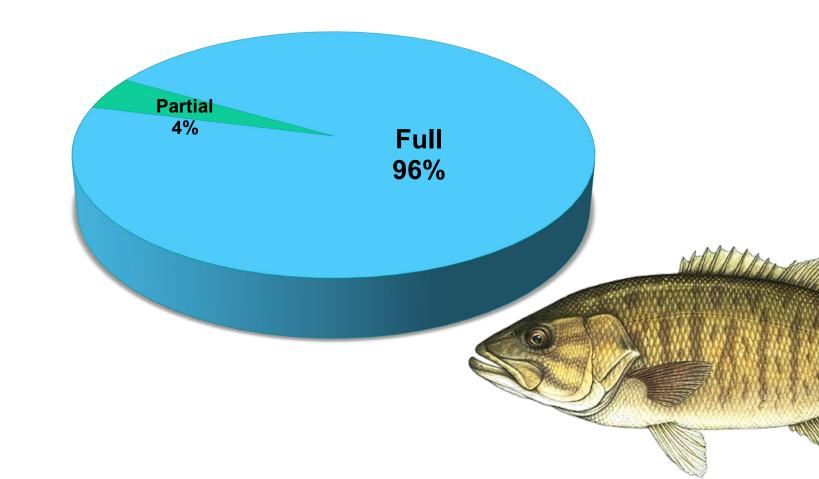
1982 Attainment Status

Little Miami National Wild & Scenic River (OEPA)

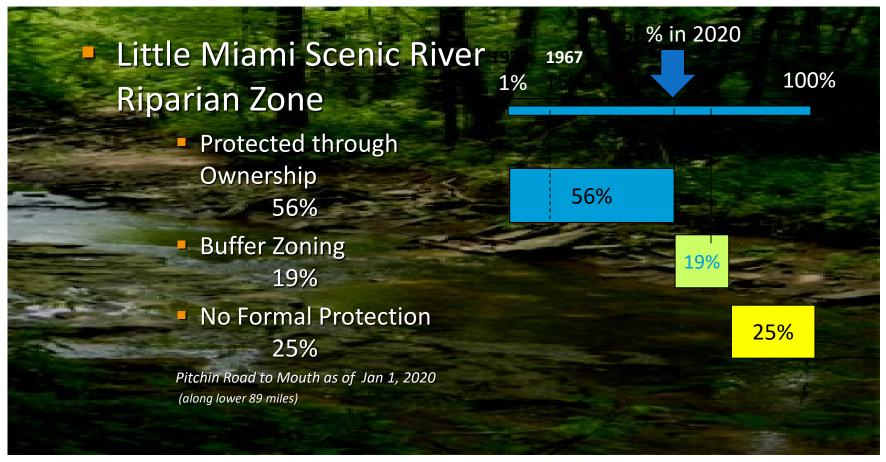


2007 Attainment Status

Little Miami National Wild & Scenic River (OEPA)





Little Miami National Wild & Scenic River Protection





LMC Protects over 2,200 acres Primarily within the Little Miami River Valley.


















Important Bird Area

Over 250 Species of Birds Utilize the Little Miami River





Little Miami Conservancy Bald Eagle Cam – Watch on YouTube and Facebook https://www.youtube.com/watch?v=fm4SSpxDkLQ



Little Miami Conservancy Bald Eagle Cam – Watch on YouTube and Facebook https://www.youtube.com/watch?v=fm4SSpxDkLQ



Freshwater Mussel Bio-Monitoring!










eDNA Fish Sampling



Potential of mapping dissolved oxygen in the Little Miami River using Sentinel-2 images and machine learning algorithms

Eric Ariel L. Salas ^{a, *}, Sakthi Subburayalu Kumaran ^a, Eric B. Partee ^b, Leeoria P. Willis ^a, Kayla Mitchell ^a

^a Agricultural Research Development Program (ARDP), Central State University, Wilberforce, OH, 45384, USA ^b Little Miami Conservancy, Loveland, OH, 45140, USA

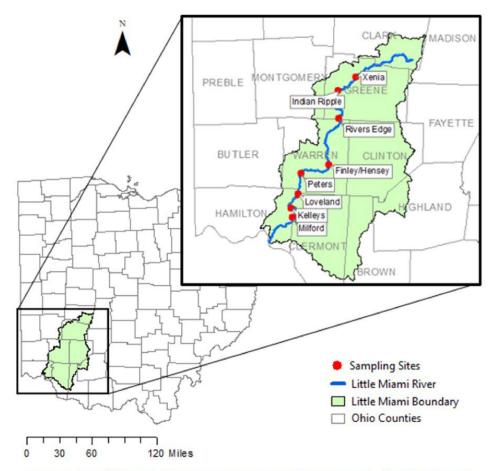


Fig. 1. The Little Miami River (LMR) is located in southwestern Ohio in the Ohio River drainage basin.











Thank You

You can help by visiting <u>www.littlemiami.org</u> to learn more about our upcoming programs and projects.

Jason Brownknight Executive Director Little Miami Conservancy 513-578-2104

brownknight@littlemiami.org